

# LAND USE SERVICES DEPARTMENT ZONING ADMINISTRATOR STAFF REPORT

**HEARING DATE: January 16th, 2025** 

**Project Description** 

**AGENDA ITEM # 2** 

Vicinity Map

APN: 0460-151-70-0000 Applicant: Smartlink, LLC. Representative: Leticia Smith

**Community**: City of Adelanto Sphere of Influence **Location**: 11054 Colusa Road Adelanto, CA 92301

**Project No.**: PROJ-2024-00119 **Staff**: Valerie Flores, Planner II

**Proposal**: Urrutia residence cell tower - Minor Use Permit for a wireless telecommunications facility (Verizon) to allow the construction and operation of an 80-foot-tall monopine with (12) panel antennas, (1) 30kw ac generator with 168-gallon fuel tank, 200A meter pedestal, and all related equipment to be enclosed within an 8-foot-tall cmu wall on 740 sf

lease area of a 2.50-acre parcel.

38 hearing Notices Sent On: December 23<sup>rd</sup>, 2024 Report Prepared By: Valerie Flores, Planner II



Â

SITE INFORMATION

Parcel Size: 2.50-acre parcel

Terrain: Flat

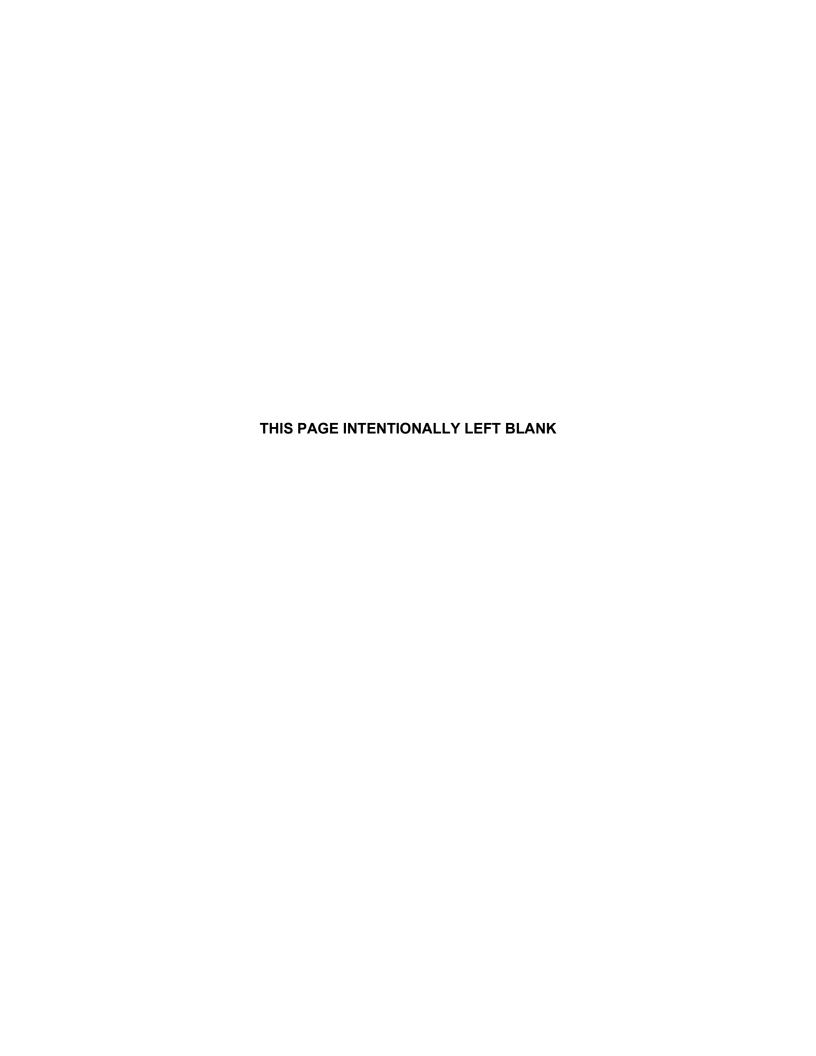
Vegetation: Native grass

#### SURROUNDING LAND DESCRIPTION:

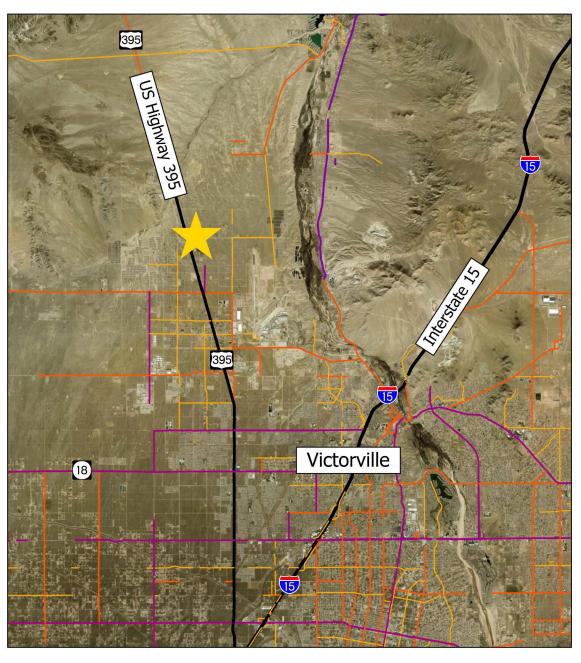
AREA	EXISTING LAND USE	LAND USE CATEGORY	LAND USE ZONING DISTRICT
Site	Single Family Residence	Rural Living (RL)	Rural Living-5-Acre Minimum (RL-5)
North	Vacant	Rural Living (RL)	Rural Living-5-Acre Minimum (RL-5)
South	Vacant	Rural Living (RL)	Rural Living-5-Acre Minimum (RL-5)
East	Vacant	Rural Living (RL)	Rural Living-5-Acre Minimum (RL-5)
West	Vacant	Rural Living (RL)	Rural Living-5-Acre Minimum (RL-5)

AGENCY
City Sphere of Influence: Adelanto No Response
Water Service: N/A Dry Project
Sewer Service: N/A Dry Project

**STAFF RECOMMENDATION:** That the Zoning Administrator **APPROVE** the Minor Use Permit for a wireless telecommunications facility (Verizon) to allow the construction and operation of an 80-foot-tall monopine and all related equipment to be enclosed within an 8-foot-tall cmu wall on 740 sf lease area of a 2.50-acre parcel. **ADOPT** the Findings as contained in the Staff Report; and **FILE** the Notice of Exemption. **APPEAL**: In accordance with Section 86.08.010 of the San Bernardino County Development Code, this action may be appealed to the Planning Commission.



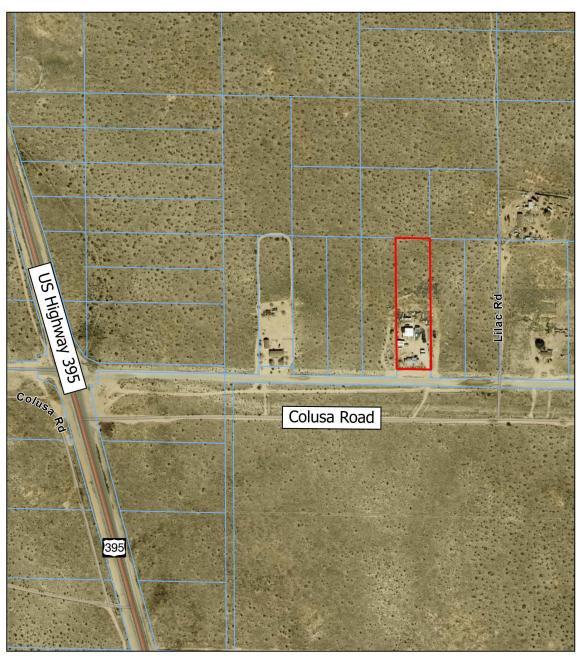
# **REGIONAL LOCATION MAP**





PROJ-2024-00119

# **VICINITY MAP**









## **LAND USE CATEGORY MAP**



Parcels

RL: Rural Living 1 du/2.5 ac max



# **ZONING DISTRICT MAP**



RL-5: Rural Living-5 ac min



## SITE PHOTOS and PHOTO SIMULATIONS

# Existing and Proposed View 1: Looking Northeast from Highway 395











# Existing and Proposed View 2: Looking Northwest from Colusa Road











## Existing and Proposed

# View 3: Looking North from Colusa Road



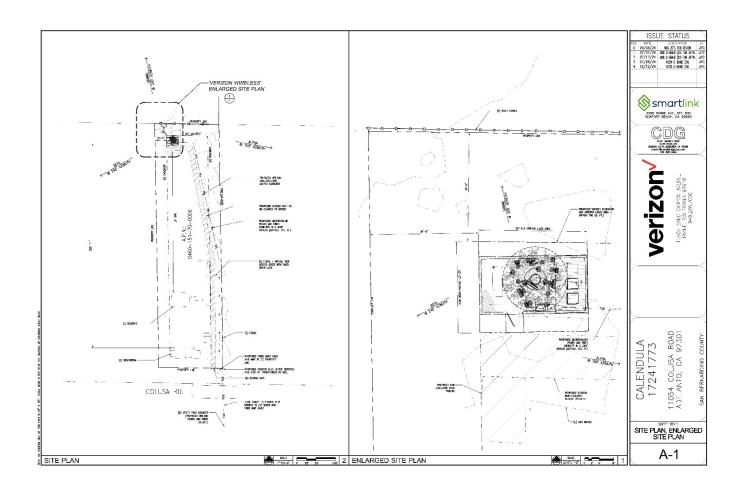




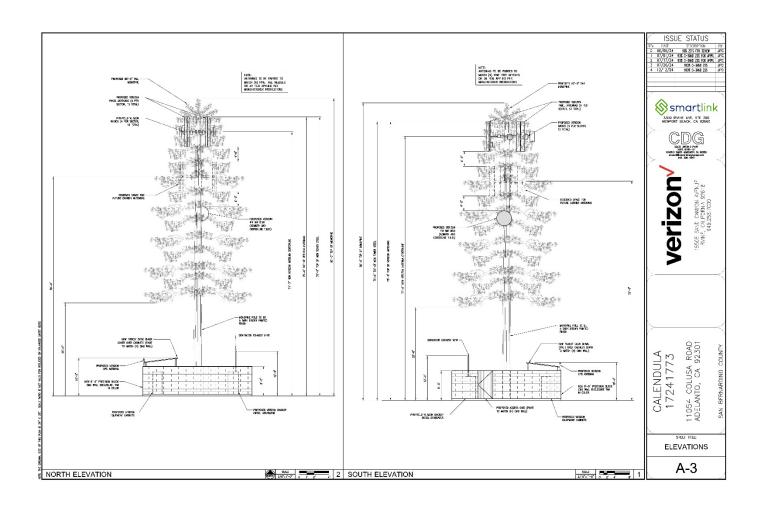




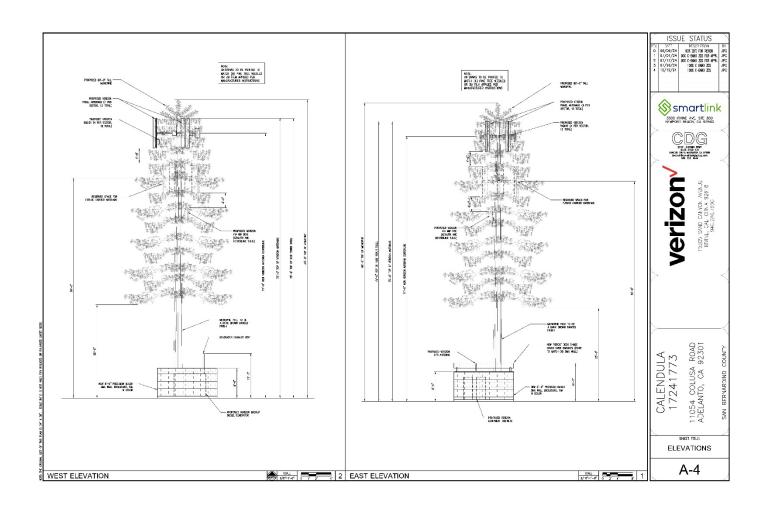
### SITE PLAN



#### NORTH AND SOUTH ELEVATION



#### WEST AND EAST ELEVATION



#### PROJECT DESCRIPTION AND BACKGROUND

Urrutia Residence Cell Tower - Minor Use Permit for a wireless telecommunications facility (Verizon) to allow the construction and operation of an 80-foot-tall monopine with (12) panel antennas, (1) 30kw ac generator with 168-gallon fuel tank, (1) 200a meter pedestal and all related equipment to be enclosed within a 8-foot-tall cmu wall on 740 sf lease area of a 2.50-acre parcel; located at 11054 Colusa Road in Adelanto, ca 92301 within the Rural Living (RL) Land Use Category and Rural Living-5-acre minimum (RL-5) Zoning District; 1st Supervisorial District; APN: 0460-151-70-0000; project number: PROJ-2024-00119.

#### **PUBLIC PROJECT NOTICES**

The Planning Division mailed thirty-eight (38) Project Notices on November 18<sup>th</sup>, 2024. No comments were received.

#### **PUBLIC HEARING NOTICES**

Thirty-eight (38) Public Hearing Notices were mailed on December 23<sup>rd</sup>, 2024, for this Zoning Administrator Hearing. No comments have been received to date.

#### **Sphere of Influence – City of Adelanto**

The Planning Division mailed and emailed Project Notice to the City of Adelanto on November 18<sup>th</sup>, 2024. No comments were received. The Planning Division mailed and emailed Notice of Hearing on December 23<sup>rd</sup>, 2024. No comments were received.

#### **PROJECT ANALYSIS:**

<u>Site Planning:</u> The subject property is located in the Rural Living (RL) Land Use Category and Rural Living-5-Acre Minimum (RL-5) Zoning District.

According to Table LU-1. Land Use Categories of the County Wide Plan, the Rural Living Land Use Category allows public and quasi-public facilities such as parks, religious facilities, schools, and sheriff stations, and fire stations. A Wireless Telecommunications Facility is considered a compatible use when all development code standards can be met.

According § 84.27.060 Review Procedures, (a) Conditional *Use Permit Required*. All wireless telecommunications facility projects shall be subject to a Conditional Use Permit/Minor Use Permit in compliance Chapter 85.06 (Conditional Use Permit/Minor Use Permit), with controversial projects requiring a public hearing before the Commission. Projects shall not be considered controversial solely on the basis of radio frequency emissions for all wireless telecommunications facilities. A Minor Use Permit is required for a Wireless Telecommunications facility in the Rural Living-5-Acre Minimum (RL-5) Zoning District.

<u>Development Code Compliance Summary:</u> The project satisfies all applicable development standards of the Development Code in the Rural Living-5-Acre Minimum (RL-5) Zoning District, as described in the following table:

#### **Table 1 Project Code Compliance**

Project Component	Development Code Standard	Project Plans	
Chapter 84.27			
Wireless Telecommunication	Minor Use Permit	Minor Use Permit	
Facilities			
Structure Height § 84.27.030	120 feet	80 feet	
Separation from Residences § 84.27.040	300 feet	529 feet	
Minimizing Impacts §84.27.050 (b) Separation from Existing Facility	2,000 feet from another visible telecommunications facility	No telecommunications facility within 2,000 feet	
Project Notices § 84.27.070	Rural Areas - 1,000 feet	November 18 <sup>th</sup> , 2024 38 project notices 1,000 feet	
Interjurisdictional Review § 84.27.110	Sphere of Influence of City	November 18 <sup>th</sup> , 2024 No comments received from the City of Adelanto	

#### Separation from Residences § 84.27.040

<u>Separation from Residence:</u> According to Section 84.27.040, telecommunication towers and antennas shall not be located closer than 300 feet or a distance equal to 200 percent of the height of the tower, whichever is greater, from an off-site residence. The nearest residence is located approximately 529 feet south of the project site. The project meets this development standard.

The adjacent properties are vacant, and their parcels are 2.50-acres or larger in size. It is unlikely that future residences will be within 300 feet of the proposed telecommunication tower.

#### Minimizing Impacts § 84.27.050

<u>Separation from Other Facility:</u> According to Section 84.27.050 (b), no telecommunications facility or antenna that is visible to the public from off the applicant's property shall be installed closer than 2,000 feet from another visible telecommunications facility or antenna without a variance, unless it is a co-location or joint location facility. This provision shall not apply to situations where either the existing or the proposed telecommunications facility or antenna within 2,000 feet uses a camouflage or stealth design approved by the County. There is no colocation option available within 2,000 linear feet of the proposed project.

<u>Ridgeline Sites</u>: According to Section 84.27.050 (c), telecommunication facilities in areas of high visibility within sensitive viewsheds shall be sited below the ridgeline as viewed from a distance and designed to minimize their profile (e.g., screened, depressed, or located behind berms, trees, etc.). The proposed project is not in an area of high visibility within sensitive viewsheds.

<u>Non-Reflective Colors</u>: According to Section 84.27.050 (d), Structures, poles, towers, antenna supports, antennas and other components of each telecommunication site shall be treated with non-reflective colors to provide concealment of the facilities. The proposed wireless facility is an 80-foot-tall monopine. The faux-pine design is non-reflective.

<u>Camouflaging</u>: According to Section 84.27.050 (e), for facilities that are not stealthed, telecommunication facilities and antennas and ground equipment shall blend with the predominant viewing background to the maximum extent practical, except when the treatment does not comply with Federal Aviation Authority (FAA) requirements. The proposed project would be located in the rear of the 2.50-acre parcel and enclosed within an 8-foot-tall CMU block wall that will be a desert color to help blend appropriately. The color of the block wall will be approved to the satisfaction of the Planning Division. The faux-pine design was approved by the property owner.

#### **ENVIRONMENTAL REVIEW:**

California Environmental Quality Act (CEQA): All projects are subject to the provisions of CEQA and must be reviewed for compliance. Planning Staff determined that the Project proposal qualifies for a Class 3 Categorical Exemption under Section 15303 of CEQA which applies to the new construction and location of small structures and appurtenant equipment. Therefore, the filing of a Notice of Exemption is recommended. The exemption prepared for this project reflects the Planning Division's independent judgment in making this determination.

#### **RECOMMENDATION:** That the Zoning Administrator:

- 1. ADOPT the Findings and Conditions of Approval as included with the Staff Report; and
- 2. **APPROVE** the Minor Use Permit for a wireless telecommunications facility (Verizon) to allow the construction and operation of an 80-foot-tall monopine with (12) panel antennas, (1) 30kw ac generator with 168-gallon fuel tank, (1) 200a meter pedestal and all related equipment to be enclosed within a 8-foot-tall cmu wall on 740 sf lease area of a 2.50-acre parcel; located at 11054 Colusa Road in Adelanto, within the Rural Living (RL) Land Use Category and Rural Living-5-acre minimum (RL-5) Zoning District; 1st Supervisorial District; APN: 0460-151-70-0000; project number: PROJ-2024-00119; and
- 3. **DIRECT** Land Use Services staff to file the Notice of Exemption in accordance with the California Environmental Quality Act.

#### **ATTACHMENTS**:

**EXHIBIT A:** Findings

**EXHIBIT B:** Conditions of Approval

**EXHIBIT C:** Project Plans

**EXHIBIT D:** Notice of Exemption

Page 1 of 3

#### **FINDINGS: MINOR USE PERMIT**

URRUTIA RESIDENCE CELL TOWER - MINOR USE PERMIT FOR A WIRELESS TELECOMMUNICATIONS FACILITY (VERIZON) TO ALLOW THE CONSTRUCTION AND OPERATION OF AN 80-FOOT-TALL MONOPINE WITH (12) PANEL ANTENNAS, (1) 30KW AC GENERATOR WITH 168-GALLON FUEL TANK, (1) 200A METER PEDESTAL AND ALL RELATED EQUIPMENT TO BE ENCLOSED WITHIN A 8-FOOT-TALL CMU WALL ON 740 SF LEASE AREA OF A 2.50-ACRE PARCEL; LOCATED AT 11054 COLUSA ROAD IN ADELANTO, CA 92301 WITHIN THE RURAL LIVING (RL) LAND USE CATEGORY AND RURAL LIVING-5-ACRE MINIMUM (RL-5) ZONING DISTRICT; 1ST SUPERVISORIAL DISTRICT; APN: 0460-151-70-0000; PROJECT NUMBER: PROJ-2024-00119.

The following Chapter 85.06.040(a) *General findings for all Use Permits (Conditional and Minor)* must be made in the affirmative in order to approve the Project's Minor Use Permit:

1. THE SITE FOR THE PROPOSED USE IS ADEQUATE IN TERMS OF SHAPE AND SIZE TO ACCOMMODATE THE PROPOSED USE AND ALL LANDSCAPING, OPEN SPACE, SETBACKS, WALLS AND FENCES, YARDS, AND OTHER REQUIRED FEATURES PERTAINING TO THE APPLICATION.

The 2.50-acre parcel is an adequate size and shape to accommodate the 80-foot-tall, monopine and all landscaping, open space, setbacks, walls and fences, yards, and other required features pertaining to the application. There is adequate space onsite to accommodate the enclosure with appropriate screening and setbacks. The facility complies with the minimum 300-foot separation from the nearest single-family home. The facility complies with the required 2,000-foot separation requirement from another wireless communications facility.

2. THE SITE FOR THE PROPOSED USE HAS ADEQUATE ACCESS, WHICH MEANS THAT THE SITE DESIGN INCORPORATES APPROPRIATE STREET AND HIGHWAY CHARACTERISTICS TO SERVE THE PROPOSED USE.

The proposed project is accessible from Colusa Road. Colusa Road incorporates appropriate street characteristics to serve the proposed wireless communications facility.

3. THE PROPOSED USE WILL NOT HAVE A SUBSTANTIAL ADVERSE EFFECT ON ABUTTING PROPERTY OR THE ALLOWED USE OF THE ABUTTING PROPERTY, WHICH MEANS THE USE WILL NOT GENERATE EXCESSIVE NOISE, TRAFFIC, VIBRATION, LIGHTING, GLARE, OR OTHER DISTURBANCE.

The proposed wireless facility is located on a 2.50-acre parcel. The nearest residence is located approximately 529 feet south of the project site. Furthermore, an unmanned wireless facility does not generate excessive noise, traffic, light, glare, or other type of disturbance. Therefore, the use would not have adverse effects on abutting properties.

Page 2 of 3 EXHIBIT A

# 4. THE PROPOSED USE AND MANNER OF DEVELOPMENT ARE CONSISTENT WITH THE GOALS, MAPS, POLICIES, AND STANDARDS OF THE COUNTY GENERAL PLAN AND ANY APPLICABLE COMMUNITY OR SPECIFIC PLAN.

The proposed wireless telecommunications facility is consistent with the goals, policies, standards and maps of the Countywide Plan. The project specifically implements the following San Bernardino County General Plan goals and policies: IU-5.2; "County encourage the expansion of advanced mobile and fixed wireless communication technologies that improve service, coverage, and reliability throughout the county." and IU-5.6, an intent to "County encourage infrastructure, telecommunication, and utility planning and projects to coordinate so that improvements are made concurrently or in such a manner that minimizes disruption to right-of-way and reduces costs." thus reducing dependency on non-renewable energy sources.

5. THERE IS SUPPORTING INFRASTRUCTURE, EXISTING OR AVAILABLE, CONSISTENT WITH THE INTENSITY OF THE DEVELOPMENT, TO ACCOMMODATE THE PROPOSED PROJECT WITHOUT SIGNIFICANTLY LOWERING SERVICE LEVELS.

There is supporting infrastructure, available to accommodate the proposed development without significantly lowering service levels. The unmanned nature of the proposed project and its limited scope of activities will only minimally increase service demands. Due to the periodic nature of inspection and maintenance trips created by this proposal, no potentially significant adverse impacts are anticipated.

6. THE LAWFUL CONDITIONS STATED IN THE APPROVAL ARE DEEMED REASONABLE AND NECESSARY TO PROTECT THE OVERALL PUBLIC HEALTH, SAFETY AND GENERAL WELFARE.

This facility was reviewed and conditioned by various County agencies to ensure compliance with County development standards. All related equipment will be integrated with the proposed facility and will be screened from view. Therefore, the conditions stated in the approval are deemed necessary to protect the overall public health, safety and general welfare

7. THE DESIGN OF THE SITE HAS CONSIDERED THE POTENTIAL FOR THE USE OF SOLAR ENERGY SYSTEMS AND PASSIVE OR NATURAL HEATING AND COOLING OPPORTUNITIES.

The proposed facility will not utilize solar energy for power. However, the sites design will allow for the placement of solar energy systems, if needed in the future.

#### ADDITIONAL MINOR USE PERMIT FINDINGS:

8. THERE ARE NO CIRCUMSTANCES THAT WOULD RESULT IN STANDARDS OR CONDITIONS NOT BEING ABLE TO ADEQUATELY MITIGATE ENVIRONMENTAL IMPACTS.

A Notice of Exemption (NOE) has been prepared in compliance with the California Environmental Quality Act (CEQA) and represents the independent judgment of the County

Page 3 of 3 EXHIBIT A

acting as lead agency for the project. The Project meets the Categorical Exemption guidelines and has been determined to be exempt from the provisions of the California Environmental Quality Act (CEQA) because the project consists of the construction of limited numbers of new structures and installation of small new equipment and facilities, per section 15303: "New Construction or Conversion of Small Structures.

9. THE PROJECT IS PLANNED FOR IMMEDIATE DEVELOPMENT AND DOES NOT INCLUDE A PHASED DEVELOPMENT.

The project is planned for immediate development and does not include any future, phased development.

10. THE PROJECT IS NOT LIKELY TO RESULT IN CONTROVERSY.

No comments were received during the public comment period.

#### FINDINGS: CALIFORNIA ENVIRONMENTAL QUALITY ACT (CEQA)

11. THE PROJECT WILL NOT HAVE A SIGNIFICANT ADVERSE IMPACT ON THE ENVIRONMENT, SUBJECT TO THE IMPLEMENTATION OF THE PROPOSED CONDITIONS OF APPROVAL AND MITIGATION MEASURES.

The project was determined to be exempt from the California Environmental Quality Act as noted above. The Project will not have a significant adverse impact on the environment with the implementation of the required conditions of approval.



# **Conditions of Approval**

**Record:** PROJ-2024-00119 **System Date:** 01/10/2025

Record Type: Project Application Primary APN: 0460151700000

Record Status: Decision Pending Application Name: MINOR USE PERMIT - WIRELESS

**TELECOMMUNICATIONS** 

**FACILITY** 

Effective Date: 01/27/2025 Expiration Date: 01/27/2028

**Description:** URRUTIA RESIDENCE CELL TOWER - MINOR USE PERMIT FOR A WIRELESS

TELECOMMUNICATIONS FACILITY (VERIZON) TO ALLOW THE CONSTRUCTION AND OPERATION OF AN 80-FOOT-TALL MONOPINE WITH (12) PANEL ANTENNAS, (1) 30KW AC GENERATOR WITH 168-GALLON FUEL TANK, (1) 200A METER PEDESTAL AND ALL RELATED EQUIPMENT TO BE ENCLOSED WITHIN A 8-FOOT-TALL CMU WALL ON 740 SF LEASE AREA OF A 2.50-ACRE PARCEL; LOCATED AT 11054 COLUSA ROAD IN ADELANTO, CA 92301 WITHIN THE RURAL LIVING (RL) LAND USE CATEGORY AND RURAL LIVING-5-ACRE MINIMUM (RL-5) ZONING DISTRICT; 1ST SUPERVISORIAL DISTRICT; APN: 0460-151-70-0000; PROJECT NUMBER: PROJ-2024-00119.

#### This document does not signify project approval.

If the project has been approved, then an effective date and an expiration date for these conditions can be found below. This content reflects County records as at the System Date and time below.

The following conditions of approval have been imposed for the project identified below. The applicant/developer shall complete all conditions of approval stipulated in the approval letter.

Conditions of Approval are organized by project phase, then by status, and finally by department imposing the condition.

On-going conditions must be complied with at all times. For assistance interpreting the content of this document, please contact the Land Use Services Department Planning Division.

Contact information is provided at the end of this document for follow-up on individual conditions.

#### **ON-GOING**

#### **Land Use Services - Planning**

#### 1 <u>Project Approval Description (CUP/MUP)</u> - Status: Outstanding

This Minor Use Permit (PROJ-2024-00119) is conditionally approved to allow the construction and operation of an 80-foot-tall monopine with (12) panel antennas, (1) 30kw ac generator with 168-gallon fuel tank, and all related equipment to be enclosed within a 8-foot-tall cmu wall on 740 sf lease area of a 2.50-acre parcel, in compliance with the San Bernardino County Code (SBCC), California Building Codes (CBC), the San Bernardino County Fire Code (SBCFC), the following Conditions of Approval, the approved site plan, and all other required and approved reports and displays (e.g. elevations). The developer shall provide a copy of the approved conditions and the approved site plan to every current and future project tenant, lessee, and property owner to facilitate compliance with these Conditions of Approval and continous use requirements for the Project.

#### 2 **Project Location** - Status: Outstanding

The Project site is located at 11054 Colusa Road in Adelanto, CA 92301.

#### 3 **Revisions** - Status: Outstanding

Any proposed change to the approved Project and/or conditions of approval shall require that an additional land use application (e.g. Revision to an Approved Action) be submitted to County Land Use Services for review and approval.

#### 4 **Indemnification** - Status: Outstanding

In compliance with SBCC §81.01.070, the developer shall agree, to defend, indemnify, and hold harmless the County or its "indemnitees" (herein collectively the County's elected officials, appointed officials (including Planning Commissioners), Zoning Administrator, agents, officers, employees, volunteers, advisory agencies or committees, appeal boards or legislative body) from any claim, action, or proceeding against the County or its indemnitees to attack, set aside, void, or annul an approval of the County by an indemnitee concerning a map or permit or any other action relating to or arising out of County approval, including the acts, errors or omissions of any person and for any costs or expenses incurred by the indemnitees on account of any claim, except where such indemnification is prohibited by law. In the alternative, the developer may agree to relinquish such approval. Any condition of approval imposed in compliance with the County Development Code or County General Plan shall include a requirement that the County acts reasonably to promptly notify the developer of any claim, action, or proceeding and that the County cooperates fully in the defense. The developer shall reimburse the County and its indemnitees for all expenses resulting from such actions, including any court costs and attorney fees, which the County or its indemnitees may be required by a court to pay as a result of such action. The County may, at its sole discretion, participate at its own expense in the defense of any such action, but such participation shall not relieve the developer of their obligations under this condition to reimburse the County or its indemnitees for all such expenses. This indemnification provision shall apply regardless of the existence or degree of fault of indemnitees. The developer's indemnification obligation applies to the indemnitees' "passive" negligence but does not apply to the indemnitees' "sole" or "active" negligence or "willful misconduct" within the meaning of Civil Code Section 2782.

#### 5 Additional Permits - Status: Outstanding

The developer shall ascertain compliance with all laws, ordinances, regulations and any other requirements of Federal, State, County and Local agencies that may apply for the development and operation of the approved land use. These may include but are not limited to: a. FEDERAL: b. STATE: c. COUNTY: d. LOCAL:

#### 6 **Expiration** - Status: Outstanding

This project permit approval shall expire and become void if it is not "exercised" within 36 months of the effective date of this approval, unless an extension of time is approved. The permit is deemed "exercised" when either: (a.) The permittee has commenced actual construction or alteration under a validly issued building permit, or (b.) The permittee has substantially commenced the approved land use or activity on the project site, for those portions of the project not requiring a building permit. (SBCC §86.06.060) (c.) Occupancy of approved land use, occupancy of completed structures and operation of the approved and exercised land use remains valid continuously for the life of the project and the approval runs with the land, unless one of the following occurs: - Construction permits for all or part of the project are not issued or the construction permits expire before the structure is completed and the final inspection is approved. - The land use is determined by the County to be abandoned or non-conforming. - The land use is determined by the County to be not operating in compliance with these conditions of approval, the County Code, or other applicable laws, ordinances or regulations. In these cases, the land use may be subject to a revocation hearing and possible termination. PLEASE NOTE: This will be the ONLY notice given of this approval's expiration date. The developer is responsible to initiate any Extension of Time application.

#### 7 <u>Continous Effect/Revocation</u> - Status: Outstanding

All of the conditions of this project approval are continuously in effect throughout the operative life of the project for all approved structures and approved land uses/activities. Failure of the property owner or developer to comply with any or all of the conditions at any time may result in a public hearing and possible revocation of the approved land use, provided adequate notice, time and opportunity is provided to the property owner, developer or other interested party to correct the non-complying situation.

#### 8 **Extension of Time** - Status: Outstanding

Extensions of time to the expiration date (listed above or as otherwise extended) may be granted in increments each not to exceed an additional three years beyond the current expiration date. An application to request consideration of an extension of time may be filed with the appropriate fees no less than thirty days before the expiration date. Extensions of time may be granted based on a review of the application, which includes a justification of the delay in construction and a plan of action for completion. The granting of such an extension request is a discretionary action that may be subject to additional or revised conditions of approval or site plan modifications. (SBCC §86.06.060)

#### 9 **Project Account** - Status: Outstanding

The Project account number is PROJ-2024-00119. This is an actual cost project with a deposit account to which hourly charges are assessed by various county agency staff (e.g. Land Use Services, Public Works, and County Counsel). Upon notice, the "developer" shall deposit additional funds to maintain or return the account to a positive balance. The "developer" is responsible for all expense charged to this account. Processing of the project shall cease, if it is determined that the account has a negative balance and that an additional deposit has not been made in a timely manner. A minimum balance of \$1,000.00 must be in the project account at the time the Condition Compliance Review is initiated. Sufficient funds must remain in the account to cover the charges during each compliance review. All fees required for processing shall be paid in full prior to final inspection, occupancy and operation of the approved use.

#### 10 **<u>Development Impact Fees</u>** - Status: Outstanding

Additional fees may be required prior to issuance of development permits. Fees shall be paid as specified in adopted fee ordinances

#### 11 **Performance Standards** - Status: Outstanding

The approved land uses shall operate in compliance with the general performance standards listed in the County Development Code Chapter 83.01, regarding air quality, electrical disturbance, fire hazards (storage of flammable or other hazardous materials), heat, noise, vibration, and the disposal of liquid waste

#### 12 **Continuos Maintenance** - Status: Outstanding

The Project property owner shall continually maintain the property so that it is visually attractive and not dangerous to the health, safety and general welfare of both on-site users (e.g. employees) and surrounding properties. The property owner shall ensure that all facets of the development are regularly inspected, maintained and that any defects are timely repaired. Among the elements to be maintained, include but are not limited to: a) Annual maintenance and repair: The developer shall conduct inspections for any structures, fencing/walls, driveways, and signs to assure proper structural, electrical, and mechanical safety. b) Graffiti and debris: The developer shall remove graffiti and debris immediately through weekly maintenance. c) Landscaping: The developer shall maintain landscaping in a continual healthy thriving manner at proper height for required screening. Drought-resistant, fire retardant vegetation shall be used where practicable. Where landscaped areas are irrigated it shall be done in a manner designed to conserve water, minimizing aerial spraying. d) Dust control: The developer shall maintain dust control measures on any undeveloped areas where landscaping has not been provided. e) Erosion control: The developer shall maintain erosion control measures to reduce water runoff, siltation, and promote slope stability. f) External Storage: The developer shall maintain external storage, loading, recycling and trash storage areas in a neat and orderly manner, and fully screened from public view. Outside storage shall not exceed the height of the screening walls. g) Metal Storage Containers: The developer shall NOT place metal storage containers in loading areas or other areas unless specifically approved by this or subsequent land use approvals. h) Screening: The developer shall maintain screening that is visually attractive. All trash areas, loading areas, mechanical equipment (including roof top) shall be screened from public view. i) Signage: The developer shall maintain all on-site signs, including posted area signs (e.g. "No Trespassing") in a clean readable condition at all times. The developer shall remove all graffiti and repair vandalism on a regular basis. Signs on the site shall be of the size and general location as shown on the approved site plan or subsequently a County-approved sign plan. j) Lighting: The developer shall maintain any lighting so that they operate properly for safety purposes and do not project onto adjoining properties or roadways. Lighting shall adhere to applicable glare and night light rules. k) Parking and on-site circulation: The developer shall maintain all parking and onsite circulation requirements, including surfaces, all markings and traffic/directional signs in an un-faded condition as identified on the approved site plan. Any modification to parking and access layout requires the Planning Division review and approval. The markings and signs shall be clearly defined, un-faded and legible; these include parking spaces, disabled space and access path of travel, directional designations and signs, stop signs, pedestrian crossing, speed humps and "No Parking", "Carpool", and "Fire Lane" designations. I) Fire Lanes: The developer shall clearly define and maintain in good condition at all times all markings required by the Fire Department, including "No Parking" designations and "Fire Lane" designations.

#### 13 <u>Clear Sight Triangle</u> - Status: Outstanding

Adequate visibility for vehicular and pedestrian traffic shall be provided at clear sight triangles at all 90 degree angle intersections of public rights-of-way and private driveways. All signs, structures and landscaping located within any clear sight triangle shall comply with the height and location requirements specified by County Development Code (SBCC§ 83.02.030) or as otherwise required by County Traffic

#### 14 **<u>Lighting</u>** - Status: Outstanding

Lighting shall comply with Table 83-7 "Shielding Requirements for Outdoor Lighting in the Mountain Region and Desert Region" of the County's Development Code (i.e. "Dark Sky" requirements). All lighting shall be limited to that necessary for maintenance activities and security purposes. This is to allow minimum obstruction of night sky remote area views. No light shall project onto adjacent roadways in a manner that interferes with on-coming traffic. All signs proposed by this project shall only be lit by steady, stationary, shielded light directed at the sign, by light inside the sign, by direct stationary neon lighting or in the case of an approved electronic message center sign, an alternating message no more than once every five seconds.

#### 15 **<u>Underground Utilities</u>** - Status: Outstanding

No new above-ground power or communication lines shall be extended to the site. All required utilities shall be placed underground in a manner that complies with the California Public Utilities Commission General Order 128, and avoids disturbing any existing/natural vegetation or the site appearance.

#### 16 **Construction Hours** - Status: Outstanding

Construction will be limited to the hours of 7:00 a.m. to 7:00 p.m., Monday through Saturday in accordance with the County of San Bernardino Development Code standards. No construction activities are permitted outside of these hours or on Sundays and Federal holidays.

#### 17 <u>Construction Noise</u> - Status: Outstanding

The following measures shall be adhered to during the construction phase of the project: - All construction equipment shall be muffled in accordance with manufacturer's specifications. - All construction staging shall be performed as far as possible from occupied dwellings. The location of staging areas shall be subject to review and approval by the County prior to the issuance of grading and/or building permits. - All stationary construction equipment shall be placed in a manner so that emitted noise is directed away from sensitive receptors (e.g. residences and schools) nearest the project site.

#### 18 <u>Cultural Resources</u> - Status: Outstanding

During grading or excavation operations, should any potential paleontological or archaeological artifacts be unearthed or otherwise discovered, the San Bernardino County Museum shall be notified and the uncovered items shall be preserved and curated, as required. For information, contact the County Museum, Community and Cultural Section, telephone (909) 798-8570.

#### 19 Occupancy Condition - Status: Outstanding

Renewable Occupancy. The occupancy and use of the Telecommunications facility is limited to a renewable 10-year period, in accordance with the required Telecom Facility Agreement. The facility is subject to evaluation, renewal and extension in 10-year increments. Planning staff shall evaluate the applicability of current technology to determine if the facility should be required to be upgraded, continue as approved or be terminated. Planning staff will also evaluate whether the facility remains compatible with adjacent land uses and if any additional buffering and screening measures are appropriate. If planning staff determines that the use should be terminated, then a public hearing before the Planning Commission shall be scheduled to validate the staff determination and to determine a reasonable amortization period. Should the Planning Commission act to terminate the Telecommunications facility use, then it shall no longer be considered a valid legal use of the land after the established termination date. The wireless service provider will be granted a minimum of one year from the date of the Planning Commission action to terminate operations. Any unapproved use of the Telecommunications facility beyond the termination date shall be an enforceable violation.

#### 20 **On-going Condition** - Status: Outstanding

Abandoned Site Restoration. A wireless internet facility that is not operated for a continuous period of 12 months shall be considered abandoned. The owners of an abandoned facility shall remove all structures within 90 days of receipt of notice from the County notifying the owner of abandonment. The owner shall return the site to its approximate natural condition. If an abandoned facility is not removed within the 90- day time period, the County may remove all such structures at the owner's expense. The applicant shall restore the site to its prior natural condition or as otherwise authorized by the Planning Division. Once the telecommunication company vacates the site, future establishment of the same or similar facility shall require new land use approval through the Planning Division.

#### 21 On-going Condition - Status: Outstanding

FCC Signage. All site signage required by the Federal Communications Commission, if any, shall be maintained in a clean readable condition at all times and all graffiti and vandalism shall be removed and repaired on a regular basis.

#### **Public Health- Environmental Health Services**

#### 22 **Noise Levels** - Status: Outstanding

Noise level shall be maintained at or below County Standards, Development Code Section 83.01.080.

#### 23 **OWTS Maintenance** - Status: Outstanding

The onsite wastewater treatment system shall be maintained so as not to create a public nuisance and shall be serviced by an EHS permitted pumper.

#### 24 **Refuse Storage and Disposal** - Status: Outstanding

All refuse generated at the premises shall at all times be stored in approved containers and shall be placed in a manner so that environmental public health nuisances are minimized. All refuse not containing garbage shall be removed from the premises at least 1 time per week, or as often as necessary to minimize public health nuisances. Refuse containing garbage shall be removed from the premises at least 2 times per week, or as often if necessary to minimize public health nuisances, by a permitted hauler to an approved solid waste facility in conformance with San Bernardino County Code Chapter 8, Section 33.0830 et. seq.

#### **Public Works - Traffic**

#### 25 Access - Status: Outstanding

The access point to the facility shall remain unobstructed at all times, except a driveway access gate which may be closed after normal working hours.

#### 26 Back Out Into Public Roadways - Status: Outstanding

Project vehicles shall not back up into the project site nor shall they back out into the public roadway.

#### **INFORMATIONAL**

#### **County Fire - Community Safety**

#### 27 **F01 Jurisdiction** - Status: Outstanding

The above referenced project is under the jurisdiction of the San Bernardino County Fire Department herein "Fire Department". Prior to any construction occurring on any parcel, the applicant shall contact the Fire Department for verification of current fire protection requirements. All new construction shall comply with the current California Fire Code requirements and all applicable statutes, codes, ordinances, and standards of the Fire Department.

#### 28 **F04 Fire Permit Expiration** - Status: Outstanding

Construction permits shall automatically expire and become invalid unless the work authorized such permit is commenced within 180 days after its issuance, or if the work authorized by such permit is suspended or abandoned for a period of 180 days after the time the work is commenced. Suspension or abandonment shall mean that no inspection by the Department has occurred with 180 days of any previous inspection. After a construction permit becomes invalid and before such previously approved work recommences, a new permit shall be first obtained and the fee to recommence work shall be one-half the fee for the new permit for such work, provided no changes have been made or will be made in the original construction documents for such work, and provided further that such suspension or abandonment has not exceeded one year. A request to extend the permit may be made in writing PRIOR TO the expiration date justifying the reason that the permit should be extended.

#### 29 **F49 Cell Towers** - Status: Outstanding

Cell towers that are proposed in a Fire Safety Overlay District with a camouflaged covering [e.g. tree] shall indicate that all such exterior camouflaged coverings shall be of an approved fire resistive material.

#### 30 **F50 PSTS Interference** - Status: Outstanding

Cell site installation and operation of the proposed system shall not cause harmful interference to the County's Public Safety Telecommunications System (PSTS). If it is determined that the system causes harmful interference with PSTS operations the cell tower operations shall cease immediately upon order of the Fire Chief or other County official.

#### 31 **F70 Additional Requirements** - Status: Outstanding

In addition to the Fire requirements stated herein, other onsite and off-site improvements may be required which cannot be determined at this time and would have to be reviewed after more complete improvement plans and profiles have been submitted to this office.

#### **External Agencies**

32 **Surety Bond Required** - Status: Outstanding

Surety bond must be secured prior to Permit Issuance

#### PRIOR TO LAND DISTURBANCE

#### Land Use Services - Building and Safety

3 **Geotechnical Report** - Status: Outstanding

A geotechnical (soil) report shall be submitted to the Building and Safety Division for review and approval prior to issuance of grading permits or land disturbance.

#### Public Health – Environmental Health Services

34 **<u>Vector Control Requirement</u>** - Status: Outstanding

The project area has a high probability of containing vectors. A vector survey shall be conducted to determine the need for any required control programs. A vector clearance application shall be submitted to the appropriate Mosquito & Vector Control Program. For information, contact EHS Mosquito & Vector Control Program at (800) 442-2283 or West Valley Mosquito & Vector at (909) 635-0307.

#### PRIOR TO BUILDING PERMIT ISSUANCE

#### **Land Use Services - Planning**

#### 35 <u>Issuance/Building Permit Condition</u> - Status: Outstanding

The developer shall sign and adhere to terms of a required Telecommunications Facility Agreement, to be completed to the satisfaction of County Counsel and in coordination with County Planning, before this approval is deemed vested for continuous effect and operation. a) TFA – Co-location. The applicant shall sign an agreement with the County that clearly establishes a commitment both in design and policy to allow for future joint use or co-location of other telecommunications facilities at this same cell site. The document will be reviewed and approved by County Planning Staff, enforced through the required SUP, and retained for future reference to allow coordination with future telecommunications providers/networks in this region. b) TFA – Termination. The developer of the Telecommunications facility and the property owner shall sign an agreement with the County which states that they: Agree to terminate the described land use within ten (10) years from its approval, OR as extended, OR before any termination date established through a public hearing before the Planning Commission. Agree that no vested right to such land use shall exist after such termination date is established. Agree not to transfer ownership of the described property or operation rights of this Telecommunications facility without first notifying the prospective purchaser(s) of the provisions, limitations and these "Conditions of Approval" and the "Telecom Facility Agreement" signed to the satisfaction of County Counsel and Planning; and Agree that this agreement shall be enforced through a required Special Use Permit.

#### 36 <u>Issuance/Building Permit Condition</u> - Status: Outstanding

Telecom Tower Removal Surety. Surety in a form and manner determined acceptable to County Counsel and the Land Use Services Director shall be required for the complete removal of the telecommunication tower and other elements of the facility and submitted to Code Enforcement along with the Special Use Permit (SUP) application. The applicant shall either: a) Post a performance or other equivalent surety bond issued by an admitted surety insurer guaranteeing the complete removal of the telecommunication tower and other elements of the facility in a form or manner determined acceptable to County Counsel and the Land Use Services Director in an amount equal to 120% of the cost estimate therefore provided by a licensed civil engineer and approved by the Land Use Services Director; OR b) Cause the issuance of a certificate of deposit or an irrevocable letter of credit payable to the County of San Bernardino issued by a bank or savings association authorized to do business in this state and insured by the Federal Deposit Insurance Corporation for the purpose of guaranteeing the complete removal of the telecommunication tower and other elements of the facility in a form in a form or manner determined acceptable to County Counsel and the Land Use Services Director in an amount equal to 120% of the cost estimate therefore provided by a licensed civil engineer and approved by the Land Use Services Director.

#### County Fire - Community Safety

37 **F02 Fire Fee** - Status: Outstanding

The required fire fees shall be paid to the San Bernardino County Fire Department/Community Safety Division.

#### 38 **<u>F09 Building Plans</u>** - Status: Outstanding

Building Plans shall be submitted to the Fire Department for review and approval. The required fees shall be paid at the time of plan submittal.

#### 39 **<u>F10 Combustible Protection</u>** - Status: Outstanding

Prior to combustibles being placed on the project site an approved all-weather fire apparatus access surface and operable fire hydrants with acceptable fire flow shall be installed. The topcoat of asphalt does not have to be installed until final inspection and occupancy.

#### 40 **<u>F19 Surface</u>** - Status: Outstanding

Fire apparatus access roads shall be designed and maintained to support the imposed loads of fire apparatus and shall be surfaced so as to provide all-weather driving capabilities. Road surface shall meet the approval of the Fire Chief prior to installation. All roads shall be designed to 85% compaction and/or paving and hold the weight of Fire Apparatus at a minimum of 80K pounds.

#### 41 <u>F21 Turnaround</u> - Status: Outstanding

An approved turnaround shall be provided at the end of each roadway one hundred and fifty (150) feet or more in length. Cul-de-sac length shall not exceed six hundred (600) feet; all roadways shall not exceed a 12 % grade and have a minimum of forty-five (45) foot radius for all turns. In the Fire Safety Overlay District cul-de-sac length shall not exceed three hundred fifty (350) feet.

#### 42 **F22 Primary Access Paved** - Status: Outstanding

Prior to building permits being issued to any new structure, the primary access road shall be paved or an all-weather surface and shall be installed as specified in the General Requirement conditions including width, vertical clearance and turnouts.

#### 43 **F69 Haz-Mat Approval** - Status: Outstanding

The applicant shall contact the San Bernardino County Fire Department/Hazardous Materials Division (909) 386-8401 for review and approval of building plans, where the planned use of such buildings will or may use hazardous materials or generate hazardous waste materials.

#### **External Agencies**

#### 44 **SUP Annual Inspection** - Status: Outstanding

The applicant shall submit for review and gain approval of a Special Use Permit (SUP). The Telecommunication Tower Removal Surety shall also be submitted with the SUP application. Thereafter, the applicant shall renew the SUP annually and shall authorize an annual inspection. The SUP shall authorize inspections to review and confirm continuing compliance with the listed conditions of approval, including any mitigation measures. This compliance review shall include evaluation of the maintenance of all storage areas, landscaping, screening, and buffering. Failure to comply shall cause enforcement actions against the property. Such actions may cause a hearing or action that could result in the revocation of this approval and imposition of additional sanctions and/or penalties in accordance with established land use enforcement procedures. Any additional inspections deemed necessary by the Code Enforcement Supervisor shall constitute a special inspection and be charged at a rate in accordance with the County Fee Schedule, including travel time, not to exceed three hours, per inspection. Specifically, the SUP shall evaluate and administer the following in accordance with the related provisions of these conditions: • Telecommunication Facility maintenance. This includes all landscaping, screening, buffering, painting, and required stealthing and camouflaging elements. • Telecommunication Facility time limit. A determination shall be made every ten years through the SUP based upon technology and land use compatibility as to whether or not the authorization for the use will be renewed for an additional ten-year period. • Telecommunication Facility FCC-RF regulation reevaluation. • Telecommunication Facility Abandoned Site Restoration. • Telecommunication Facility Agreement. • Telecommunication **Tower Removal Surety** 

#### Land Use Services - Building and Safety

#### 45 **Construction Plans** - Status: Outstanding

Any building, sign, or structure to be added to, altered (including change of occupancy/use), constructed, or located on site, will require professionally prepared plans based on the most current adopted County and California Building Codes, submitted for review and approval by the Building and Safety Division.

#### 46 **Temporary Use Permit** - Status: Outstanding

A Temporary Structures (TS) permit for non-residential structures for use as office, retail, meeting, assembly, wholesale, manufacturing, and/ or storage space will be required. A Temporary Use Permit (PTUP) for the proposed structure by the Planning Division must be approved prior to the TS Permit approval. A TS permit is renewed annually and is only valid for a maximum of five (5) years.

#### **Land Use Services - Land Development**

#### 47 **Encroachment Permits** - Status: Outstanding

Prior to installation of 200A meter pedestal in existing right of way an encroachment permit is required from the County Department of Public Works, Permits/Operations Support Division, Transportation Permits Section (909) 387-1863 as well as other agencies prior to work within their jurisdiction.

#### Public Health - Environmental Health Services

#### 48 **B Existing OWTS** - Status: Outstanding

Existing Onsite Wastewater Treatment System (OWTS) can be used if applicant provides an EHS approved certification that indicated the system functions properly, meets code, has the capacity required for the proposed project, and meets LAMP requirements. Submit an OWTS certification for EHS review and approval. OWTS certification must be completed by a state licensed contractor with license A, C-36, and C42 or other qualified professionals (i.e., Registered Civil Engineer (RCE.), Registered Environmental Health Specialist (REHS), Certified Engineering Geologist (C.E.G.), etc.) Applicable EHS review fee will be invoiced upon receipt of certification.

#### 49 **B New OWTS** - Status: Outstanding

If a sewer is within 200 feet, a connection is required. The sewer connection requirement increases by 100-ft. per one Equivalent Dwelling Unit (EDU). A sewer will/will not serve letter may be required. If sewer connection and/or service are unavailable, onsite wastewater treatment system (OWTS) may then be allowed under the following conditions: a. A soil percolation report shall be submitted for EHS review and approval. b. An Alternative Treatment System (ATS), if applicable, shall be required. Submit an ATS written proposal for EHS review and approval. Soil percolation report and ATS written proposal shall be prepared by qualified professionals (i.e., Registered Civil Engineers (RCE), Registered Environmental Health Specialist (REHS), Certified Engineering Geologist (C.E.G.), etc.). Report and written proposal must be properly documented with the signature, stamp, and professional registration of the qualified professional. Applicable EHS review fee will be invoiced upon receipt of report or written proposal.

#### 50 **B Sewage Disposal** - Status: Outstanding

Method of sewage disposal shall be an EHS approved Onsite Wastewater Treatment System (OWTS) that conforms to the Local Agency Management Program (LAMP).

#### 51 <u>Demolition Inspection Required</u> - Status: Outstanding

All demolition of structures shall have a vector inspection prior to the issuance of any permits pertaining to demolition or destruction of any premises. For information, contact EHS Mosquito & Vector Control Program at (800) 442-2283 or West Valley Mosquito & Vector at (909) 635-0307.

#### 52 **Existing Wells** - Status: Outstanding

If wells are found on-site, evidence shall be provided that all wells are: (1) properly destroyed, by an approved C57 contractor and under permit from the County OR (2) constructed to EHS standards, properly sealed and certified as inactive OR (3) constructed to EHS standards and meet the quality standards for the proposed use of the water (industrial and/or domestic). Evidence, such as a well certification, shall be submitted to EHS for approval.

#### 53 **Sewer - LAFCO** - Status: Outstanding

Sewer Service Provider Verification. Please provide verification that the parcel(s) associated with the project is/are within the jurisdiction of the sewer service provider. If the parcel(s) associated with the project is/are not within the boundaries of the sewer service provider, submit to EHS verification of Local Agency Formation Commission (LAFCO) approval of either: 1. Annexation of parcels into the jurisdiction of the sewer service provider; or, 2. Out-of-agency service agreement for service outside a sewer service provider's boundaries. Such agreement/contract is required to be reviewed and authorized by LAFCO pursuant to the provisions of Government Code Section 56133.

#### 54 **Sewer Service Verification Letter** - Status: Outstanding

Applicant shall procure a verification letter from the sewer service provider identified. This letter shall state whether or not sewer connection and service shall be made available to the project by the sewer provider. The letter shall reference the Assessor's Parcel Number(s).

#### 55 <u>Water Purveyor</u> - Status: Outstanding

Water purveyor shall be EHS approved.

#### 56 Water System Permit - Status: Outstanding

A water system permit will be required and concurrently approved by the State Water Resources Control Board – Division of Drinking Water. Applicant shall submit preliminary technical report in accordance with California Health and Safety Code §116527(c) to EHS and the State Water Resources Control Board. Application must be approved prior to initiating construction of any water-related development. Source of water shall meet water quality and quantity standards. Test results, which show source meets water quality and quantity standards shall be submitted to the Division of Environmental Health Services (EHS). For information, contact the Water Section at (800) 442-2283 and SWRCB-DDW at (916) 449-5577.

#### PRIOR TO OCCUPANCY

#### **Land Use Services - Planning**

#### 57 **Fees Paid** - Status: Outstanding

Prior to final inspection by Building and Safety Division and/or issuance of a Certificate of Conditional Use by the Planning Division, the applicant shall pay in full all fees required under actual cost job number PROJ-2024-00119.

#### 58 <u>Installation of Improvements</u> - Status: Outstanding

All required on-site improvements shall be installed per approved plans.

#### 59 **Shield Lights** - Status: Outstanding

Any lights used to illuminate the site shall include appropriate fixture lamp types as listed in SBCC Table 83-7 and be hooded and designed so as to reflect away from adjoining properties and public thoroughfares and in compliance with SBCC Chapter 83.07, "Glare and Outdoor Lighting" (i.e. "Dark Sky Ordinance).

#### 60 **Condition Compliance** - Status: Outstanding

Prior to occupancy/use, all conditions shall be completed to the satisfaction of County Planning with appropriate authorizing approvals from each reviewing agency.

#### **County Fire - Community Safety**

#### 61 **F06 Inspection by Fire Department** - Status: Outstanding

Permission to occupy or use the building (Certification of Occupancy or Shell Release) will not be granted until the Fire Department inspects, approves and signs off on the Building and Safety job card for "fire final".

#### **County Fire - Hazardous Materials**

#### 62 <u>Permit Required</u> - Status: Outstanding

Prior to occupancy, a business or facility that handles hazardous materials in quantities at or exceeding 55 gallons, 500 pounds, or 200 cubic feet (compressed gas) at any one time or generates any amount of hazardous waste shall obtain hazardous material permits from this department. Prior to occupancy, the business operator shall apply for permits (Hazardous Material Handler Permit, Hazardous Waste Generator Permit, Aboveground Petroleum Storage Tank Permit, Underground Storage Tank Permit, or other applicable permits) by submitting a complete hazardous materials business plan using the California Environmental Reporting System (CERS) at http://cers.calepa.ca.gov/ or apply for exemption from permitting requirements. Contact the Office of the Fire Marshal, Hazardous Materials Section at (909) 386-8401 or visit https://sbcfire.org/hazmatcupa/ for more information.

#### Land Use Services - Building and Safety

63 **Condition Compliance Release Form Sign-off** - Status: Outstanding

Prior to occupancy all Department/Division requirements and sign-offs shall be completed.

#### **Public Health- Environmental Health Services**

64 New Public Water System Permit - Status: Outstanding

A Public Water System annual permit which meets Title 22, CCR requirements pertaining to the type of water system, shall be required. For information, contact EHS at: (800) 442-2283.

#### PRIOR TO RECORDATION

#### County Fire - Community Safety

65 **F16 Access** - Status: Outstanding

The development shall have a minimum of \_\_\_ONE\_\_\_ points of vehicular access. These are for fire/emergency equipment access and for evacuation routes. a. Single Story Road Access Width. All buildings shall have access provided by approved roads, alleys and private drives with a minimum twenty-six (26) foot unobstructed width and vertically to fourteen (14) feet six (6) inches in height. b. Multi-Story Road Access Width. Fire apparatus access roadways serving buildings that are three (3) or more stories or thirty (30) feet or more in height shall be a minimum of thirty (30) feet in unobstructed width and vertically to fourteen (14) feet six (6) inches in height.

#### **Public Health- Environmental Health Services**

66 **Individual Wells** - Status: Outstanding

If an approved water company cannot serve the project, individual wells are authorized for each daughter parcel providing that County Development Code infrastructure requirements can be met. Conceptual plans, showing that wells and septic system locations meet setback requirements, may be required (§ 83.09.060). If wells are approved, the following notes shall be placed on the Composite Development Plan (CDP), "An individual well shall be utilized as the domestic water source for each lot. The well shall be installed and approved by EHS prior to the issuance of building permits for each lot."

APN: 0460151700000 PROJ-2024-00119

Effective Date: 01/27/2025 Expiration Date: 01/27/2028

#### **Land Use Services - Planning**

#### 67 On-going Condition - Status: Outstanding

FCC Regulations. The developer of the Telecommunications facility shall operate the proposed radio/telephone equipment in strict conformance with Federal Communications Commission (FCC) regulations at all times so as not to cause a Public Health and Safety Hazard or nuisance to nearby properties and their radio and television reception. If, in the future, the FCC adopts more stringent Radio Frequency (RF) emission regulations, the developer shall submit an application to the County of San Bernardino to modify the Conditional Use Permit (CUP) in order to demonstrate compliance with the revised FCC regulations. Failure by the developer to apply for such a review of the subject CUP to conform to the FCC approval of revised RF emission regulations, shall subject this approval to possible revocation of the approval.

#### PRIOR TO FINAL INSPECTION

#### **County Fire - Community Safety**

#### **F11 Combustible Vegetation** - Status: Outstanding

Combustible vegetation shall be removed as follows: a. Where the average slope of the site is less than 15% - Combustible vegetation shall be removed a minimum distance of thirty (30) feet from all structures or to the property line, whichever is less. b. Where the average slope of the site is 15% or greater - Combustible vegetation shall be removed a minimum one hundred (100) feet from all structures or to the property line, whichever is less. County Ordinance #3586

#### 69 **F45 Fire Extinguishers** - Status: Outstanding

Hand portable fire extinguishers are required. The location, type, and cabinet design shall be approved by the Fire Department.

#### 70 **F47 Above Ground Storage Tank** - Status: Outstanding

Above Ground Storage Tank plans shall be submitted to the San Bernardino County Fire Department for review and approval prior to any installation on-site. The required Fees shall be paid at time of plan submittal.

#### 71 **F48 Material Identification Placards** - Status: Outstanding

The applicant shall install Fire Department approved material identification placards on the outside of all buildings and/or storage tanks that store or plan to store hazardous or flammable materials in all locations deemed appropriate by the Fire Department. Additional placards shall be required inside the buildings when chemicals are segregated into separate areas. Any business with an N.F.P.A. 704 rating of 2-3-3 or above shall be required to install an approved key box vault on the premises, which shall contain business access keys and a business plan.

#### 72 **F51 Commercial Addressing** - Status: Outstanding

Commercial and industrial developments of 100,000 sq. ft or less shall have the street address installed on the building with numbers that are a minimum eight (8) inches in height and with a one (1) inch stroke. The street address shall be visible from the street. During the hours of darkness, the numbers shall be electrically illuminated (internal or external). Where the building is two hundred (200) feet or more from the roadway, additional non-illuminated address identification shall be displayed on a monument, sign or other approved means with numbers that are a minimum of six (6) inches in height and three-quarter (3/4) inch stroke.

#### 73 **F55 Key Box** - Status: Outstanding

An approved Fire Department key box is required. In commercial, industrial and multi-family complexes, all swing gates shall have an approved fire department Lock (Knox ®).

#### 74 **F56 Override Switch** - Status: Outstanding

Where an automatic electric security gate is used, an approved Fire Department override switch (Knox ®) is required.

If you would like additional information regarding any of the conditions in this document, please contact the department responsible for applying the condition and be prepared to provide the Record number above for reference. Department contact information has been provided below.

Department/Agency	Office/Division	Phone Number	
Land Use Services Dept.	San Bernardino Govt. Center	(909) 387-8311	
(All Divisions)	High Desert Govt. Center	(760) 995-8140	
Web Site	https://lus.sbcounty.gov/	https://lus.sbcounty.gov/	
County Fire	San Bernardino Govt. Center	(909) 387-8400	
(Community Safety)	High Desert Govt. Center	(760) 995-8190	
Web Site	https://www.sbcfire.org/	https://www.sbcfire.org/	
County Fire	Hazardous Materials	(909) 386-8401	
	Flood Control	(909) 387-7995	
Dept. of Public Works	Solid Waste Management	(909) 386-8701	
	Surveyor	(909) 387-8149	
	Traffic	(909) 387-8186	
Web Site	https://dpw.sbcounty.gov/	https://dpw.sbcounty.gov/	
Dept. of Public Health	Environmental Health Services	(800) 442-2283	
eb Site <a href="https://dph.sbcounty.gov/programs/e">https://dph.sbcounty.gov/programs/e</a>		is/	
Local Agency Formation Commissi	on (LAFCO)	(909) 388-0480	
Web Site	http://www.sbclafco.org/	http://www.sbclafco.org/	
	Water and Sanitation	(760) 955-9885	
	Administration,		
	Park and Recreation,		
Special Districts	Roads, Streetlights,	(909) 386-8800	
	Television Districts, and Other		
External Agencies (Caltrans, U.S. Army	y, etc.)	See condition text for contact information	

# **Notice of Exemption**

1400 Te	enth Street, Room 121 nento, CA 95814	San Bernardino County Land Use Services Department Planning Division 385 North Arrowhead Avenue, First Floor San Bernardino, CA 92415-0187					
County 385 No	f the Board of Supervisors of San Bernardino rth Arrowhead Avenue, Second Floor rnardino, CA 92415-0130						
	Project Description	Applicant					
		Smartlink, LLC					
APN:	0460-151-70-0000						
APPLICANT:	Smartlink, LLC	10 Church Circle					
PROPOSAL:	Urrutia residence cell tower - Minor Use Permit for a wireless telecommunications facility	Address					
	(Verizon) to allow the construction and	Annapolis, MD 21401					
	operation of an 80-foot-tall monopine and all related equipment to be enclosed within a 8-	City, State, Zip					
	foot-tall cmu wall on 740 sf lease area of a 2.50-acre parcel; located at 11054 Colusa road	410-263-5465					
	in Adelanto, CA 92301 within the Rural Living	Phone					
	(RL) land use category and Rural Living-5-Acre Minimum (RL-5) zoning district; 1st supervisorial district; APN: 0460-151-70-0000;	Representative					
	project number: PROJ-2024-00119.	Leticia Smith					
JCS:	PROJ-2024-00119	Name					
COMMUNITY: LOCATION:	Adelanto 11054 Colusa Road	10 Church Circle					
LOCATION.	Adelanto, CA 92301	Address					
	rie Flores, Planner	Annapolis, MD 21401					
Lead A	Agency Contact Person	City, State, Zip					
(!	909) 531-3035	(619) 208-2063					
	code/Telephone Number	Phone					
Exempt Status: (d	check one)						
☐ Ministeria	ıl [Sec. 21080(b)(1); 15268];						
	Emergency [Sec. 21080(b)(3); 15269(a	NI-					
		· <del>·</del>					
	cy Project [Sec. 21080(b)(4); 15269(b)(c						
☑ Categorical Exemption. State type and section number: 15303(d) New Construction or Conversion of							
small structures							
☐ Statutory	Exemptions. State code number:						
☐ Other Exe	emption <u>:</u>						
under Section 15	303 which applies to the new construer environmental review under CEQA is	exempt from CEQA as a Class 3 Categorical Exemption action and location of small structures and appurtenant not required.					
Signature	Title Date						
_	ad Agency Signed by Applic	rant					
☐ Signed by Lead Agency ☐ Signed by Applicant  Date received for filing at OPR:  Land Use Services Department - Revised November 199							